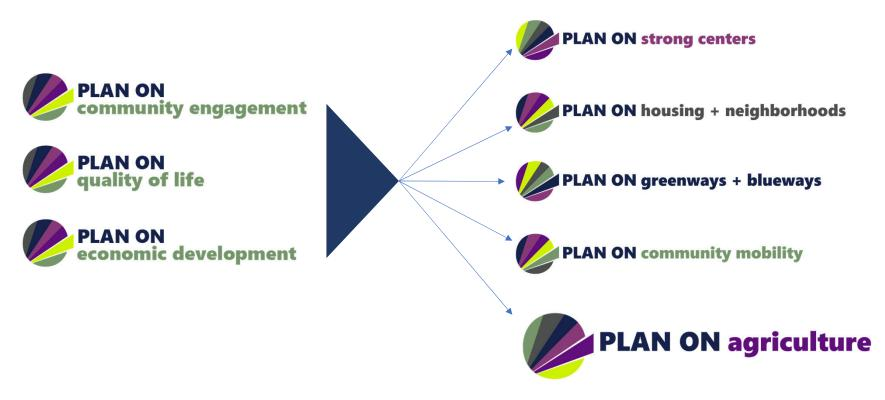
PLAN ON ONDAGA COUNTY COMPREHENSIVE PLAN





ORGANIZING PRINCIPLES + THEMATIC AREAS













ONONDAGA COUNTY

AGRICULTURE AND FARMLAND PROTECTION PLAN

agriculture.ongov.net









Supporting local agriculture is vital to the future success of Onondaga County's economy, landscape, and food system.









Assets + Analysis Changes + Challenges Ideas + Initiatives





















Agriculture + the natural environment









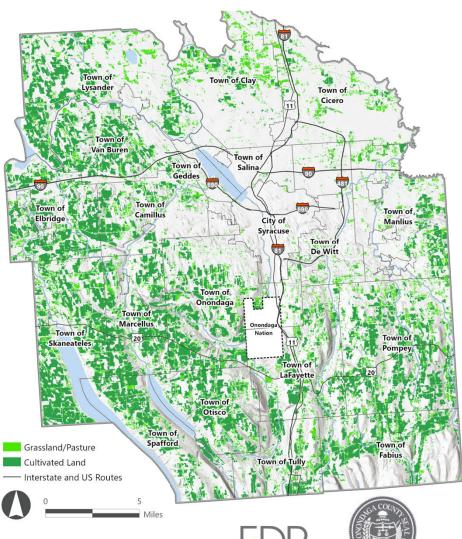




Cultivated Land









Working landscape

Contributions of farming to our landscape and economy

- 623 Farms
- \$178M direct sales
- \$178M indirect sales
- 1,399 seasonal or yearround jobs





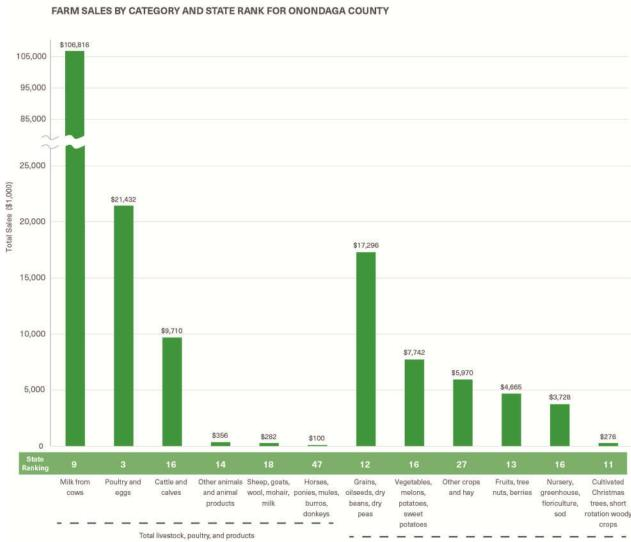













Total crops
Source: USDA NASS 2017



















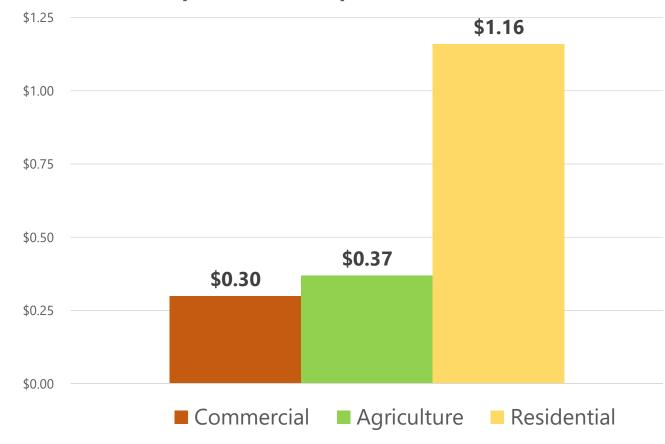




Farmland is a good municipal investment



Cost for public services per dollar revenue raised





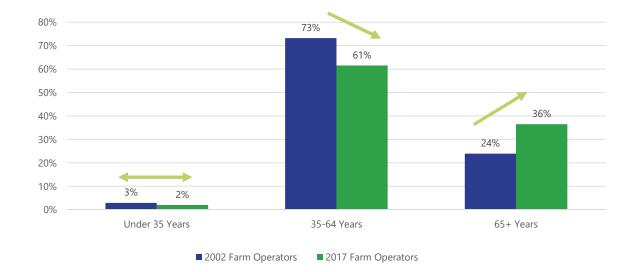


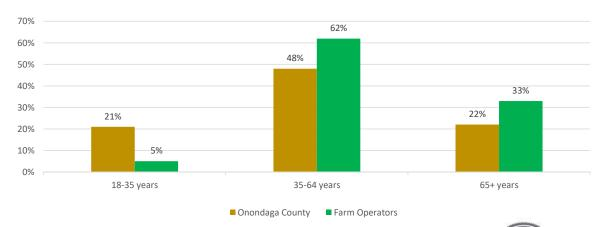




Agriculture is changing.














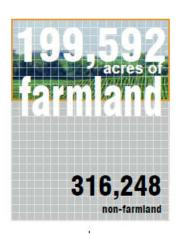


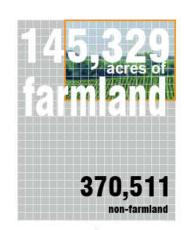
The rural landscape is changing

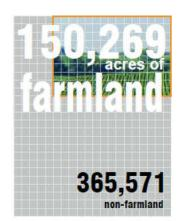












1935-----1954-----1974-----1992-----2012





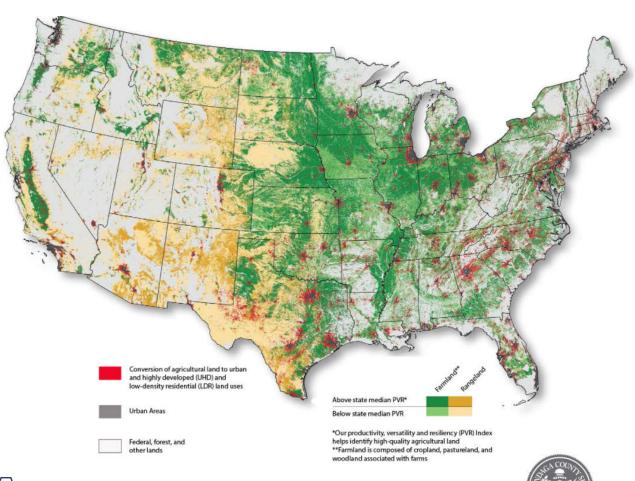






Agricultural land is a national commodity

Some of our best farmland in all 50 states is threatened.











Land competition continues to grow.

Despite the benefits, continuing agricultural operations on land with solar is a challenge for farmers and rural communities.









DISCUSSION How are these issues occurring in your community?







Our next steps will be to develop goals, strategies and big ideas.









Planning Resources

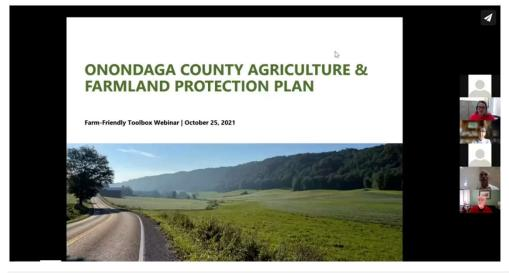
Farm-Friendly Toolbox agriculture.ongov.net/toolbox ONONDAGA COUNTY AGRICULTURE AND **FARMLAND PROTECTION**

ABOUT PROJECT TEAM THE PLAN STAY INFORMED

FARM FRIENDLY MUNICIPAL TOOLBOX

Farm Friendly Municipal Toolbox

Download the full Farm Friendly Municipal Toolbox PDF here.



Introduction	+
Farm Friendly Planning Tools	+
Farm Friendly Regulatory Tools	+
Farm Friendly Preservation Tools	+
Appendix A: Selected Definitions	+
Appendix B: Resources	+









Farmland Protection

12,000 acres

30 projects

\$20+ million value



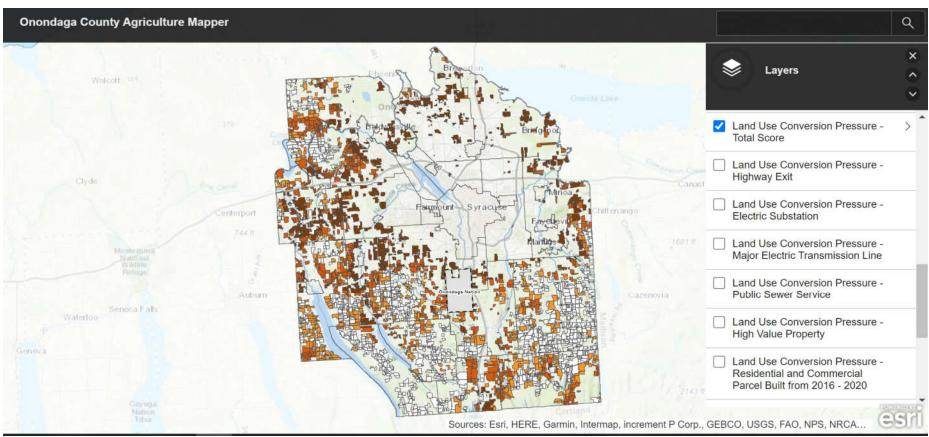








Farmland Protection Mapper











Buy Local! It's Onondaga Grown!

Encourages local spending

Recognize local food

Access to local products

Relationships with our ag neighbors

















Ideas Emerging from the Plan

Support Agritourism
Rural Planning
Strike the Balance with Solar
Value-Added Processing
Urban Agriculture
Coordination







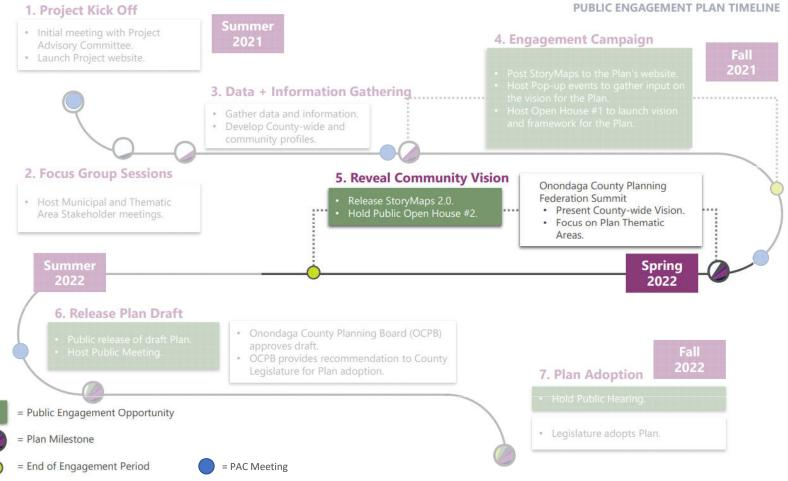


DISCUSSION How does this relate to your municipality? What are your ideas? What's missing?















NEXT STEPS

www.plan.ongov.net



Visit the project website













NEXT STEPS

www.plan.ongov.net









